


Transportation Agency for Monterey County Rail Policy Committee Meeting Monday January 8th, 2024









Proposed Multiuse Trail System within the TAMC Railway Corridor in Sand City

Existing Conditions

- Extends approximately 1.5-miles through Sand City
- Contains existing rail infrastructure
- Consists primarily of open space
- Several sections that are leased to various businesses









Potential Use of the TAMC Railway Corridor as a Multiuse Trail

Key components of the multiuse trail system

- Focus on improved regional transportation
- Minimize conflict with existing leased property
- Will not remove or obstruct existing rail infrastructure or impede the future implementation of rail transit



Existing Trail System

Monterey Recreation Trail System

- Commuter trail ends at Roberts Lake
- Riders are diverted an additional an approximately 2-miles in order to reconnect to the main trail system

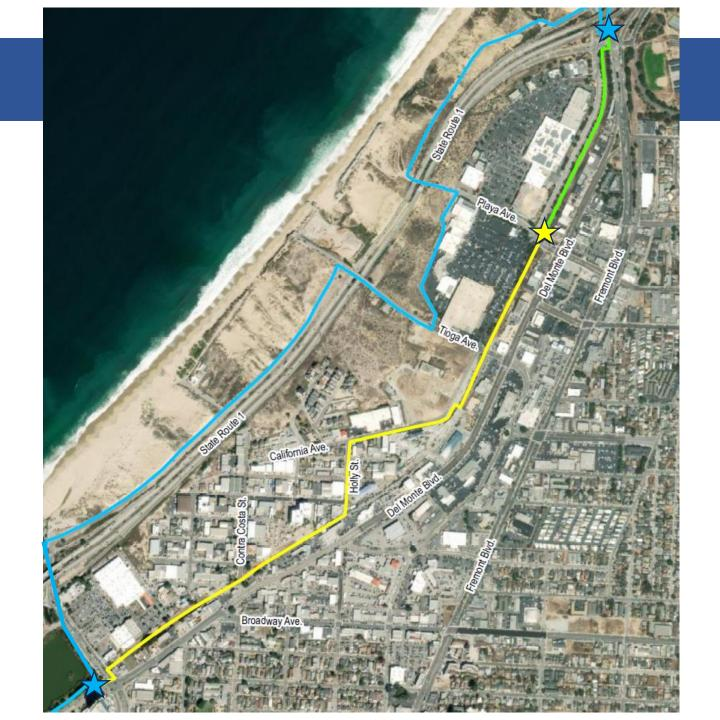
----- EXISTING TRAIL SYSTEM

----- MST SURF! FUTURE BIKE LANE

PROPOSED MULTIUSE TRAIL

★ FUTURE MST SURF! STATION

CONTECTION TO EXISTING TRAIL SYSTEM



Existing Trail System Adjacent to Existing Rail Infrastructure

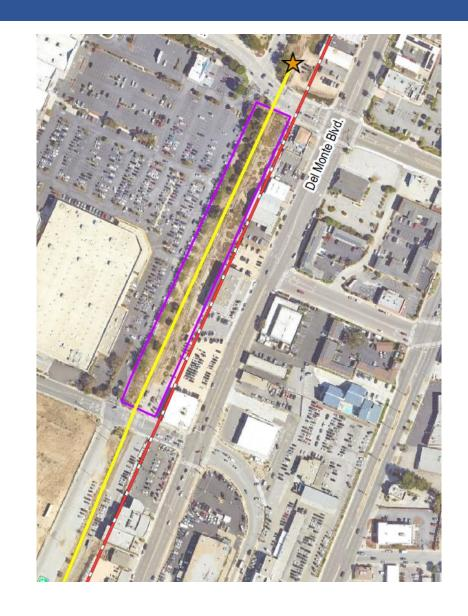




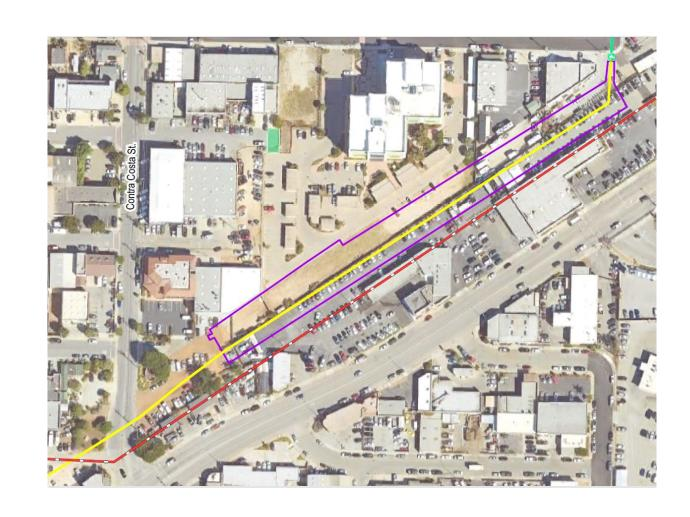
- Approximately one-mile new trail system consisting of an approximately 12-20 foot wide path to accommodate both pedestrian and bike traffic
- Creates a connection in the existing Monterey Bay Coastal Trail to the future MST SURF! Bus Rapid Transit station
- Provides opportunities for active transportation, as well as access to transit, resulting in vehicle emission reductions.



- 0.3-mile bike trail and potential parking extending from the future MST SURF station at Playa Avenue and California Avenue to the Graniterock Construction property
- 0.2-mile bike trail and potential parking extending from the corner of Holly Street and Ortiz Avenue to Contra Costa Street
- 0.2-mile bike trail within the City of Seaside connecting to the existing Monterey Bay Coastal Trail at the corner of Del Monte Boulevard and Canyon Del Rey Boulevard



- 0.3-mile bike trail and potential parking extending from the future MST SURF station at Playa Avenue and California Avenue to the Graniterock Construction property
- 0.2-mile bike trail and potential parking extending from the corner of Holly Street and Ortiz Avenue to Contra Costa Street
- 0.2-mile bike trail within the City of Seaside connecting to the existing Monterey Bay Coastal Trail at the corner of Del Monte Boulevard and Canyon Del Rey Boulevard



- 0.3-mile bike trail and potential parking extending from the future MST SURF station at Playa Avenue and California Avenue to the Graniterock Construction property,
- 0.2-mile bike trail and potential parking extending from the corner of Holly Street and Ortiz Avenue to Contra Costa Street
- 0.2-mile bike trail within the City of Seaside connecting to the existing Monterey Bay Coastal Trail at the corner of Del Monte Boulevard and Canyon Del Rey Boulevard



Improved Bike Lane Striping

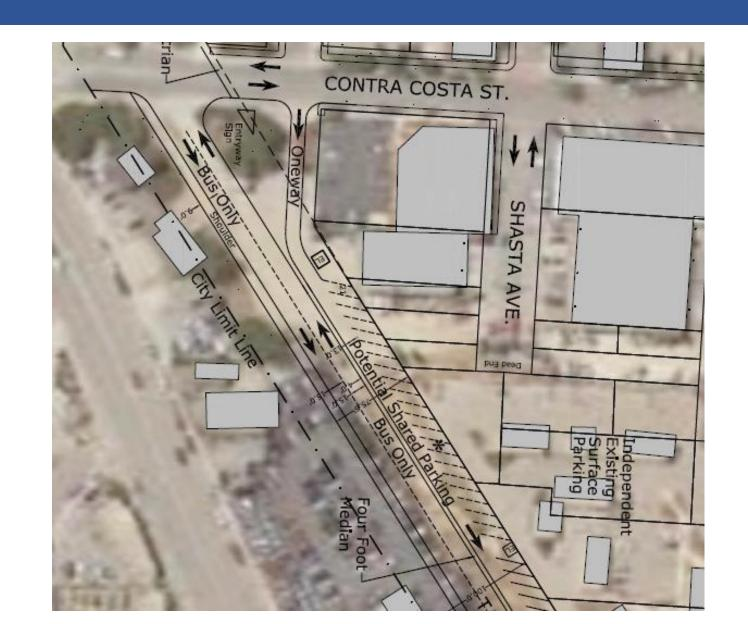
- Bike lane improvements would extend approximately 0.3-miles along California Avenue to Holly Street and along Holly Street to Ortiz Avenue
- Enhanced bike lane striping on California and Holly Street





Potential Parking

- Proposed parking would further enhance public access to the costal commuter trail system
- Provide a safe first and last mile options for transit riders
- Allows for the implementation of strategies identified in recently adopted West End Parking Plan
- The City will work with TAMC staff to ensure a fair market value lease for any property being used as parking



Project Funding and Next Steps

- In August, 2023, the City submitted an application for the Monterey Bay Air Resources Control Districts Clean Air Management Program
- The City was awarded between \$160,000 to \$250,000 to support the initial steps of the proposed multiuse trail system and bike lane improvements
- Funding will support the necessary planning and design, including project oversight, environmental review, engineering, and conceptual design, required for the future implementation of the project

