### ZERO EMISSION PASSENGER RAIL AND TRAIL PROJECT

 $\mathbf{\overline{\mathbf{A}}}$ 

//

Project Update and Purpose and Need Statement

February 27, 2024






# **Project Overview**

The ZEPRT project is developing a Concept Report to identify feasible project concepts and solutions to better support diverse transportation needs, safe access, and connection to the populated areas of Santa Cruz County and provide bicycle and pedestrian linkages.





### Background



• 2012: RTC acquired the Santa Cruz Branch Rail Line (SCBRL)

- 2021: Preferred scenario identified high-capacity zero emission passenger rail with a multi-use bicycle and pedestrian trail along the SCBRL
- 2022: RTC solicited proposals to develop the project concept and environmental documentation
- 2023: Contract awarded to HDR team and work began on the Project Concept Report

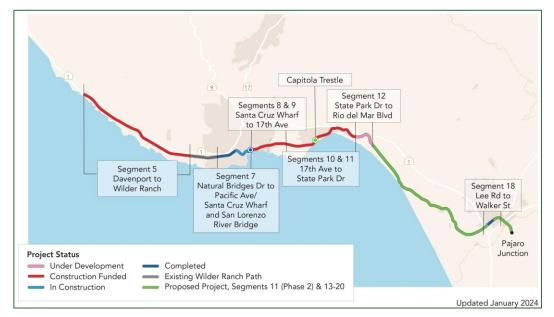


#### **Connectivity to Regional Rail and Trail Networks CALIFORNIA STATE RAIL PLAN COASTAL RAIL TRAIL**

The proposed project would integrate into the statewide rail and transit network, providing connections to intercity passenger service at Pajaro Station and Amtrak Thruway service at Santa Cruz Station.

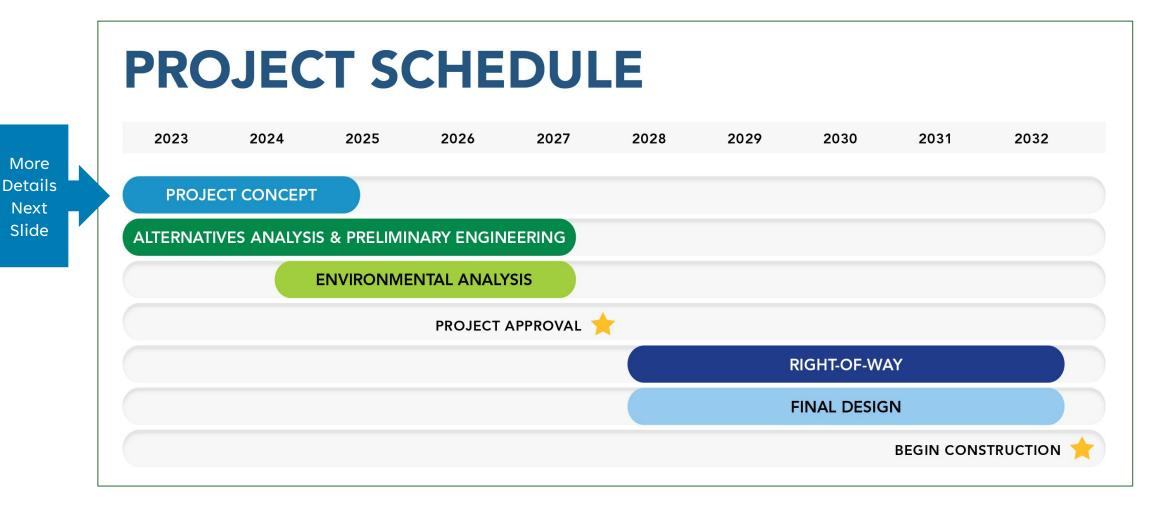


Included in this project are 12 miles of Coastal Rail Trail: Segments 13-20 from Rio del Mar Boulevard through the community of La Selva Beach and the city of Watsonville, as well as the Capitola Trestle reach (Segment 11, Phase 2).



Above map shows the status of Coastal Rail Trail projects, many of which are being implemented by others as separate projects along the SCBRL.







### **Project Concept Report**

#### **Milestones and Engagement Opportunities**



6

#### **Preliminary Purpose and Need Statement**

Summarizes the needs and constraints that drive the development of the proposed project and the priorities in the development of project alternatives.



# **Preliminary Project Needs**

Identifies mobility, accessibility and community concerns, including:

- Diverse transportation needs not fully met
- Slow transit travel times
- Insufficient alternative travel options
- VMT and GHG reduction mandates
- Bicycle and pedestrian linkages and safety



# **Preliminary Project Purpose**

Identifies opportunities to address the needs and benefit the community, including:

- Provide increased access to accessible and reliable public travel options
- Improve transit connections
- Integrate with plans for future land use
- Reduce transit travel times and improve system reliability
- Enhance bicycle and pedestrian connectivity and safety
- Promote alternative transportation modes
- Reduce vehicle miles traveled and associated GHG emissions



# **Public Engagement**

Project Information at <u>sccrtc.org/zeprt</u>

- Stakeholder Briefings
- Virtual and In-Person Open House Meetings
- Presentations at Partner Agency Meetings in February/March

Feedback will be used to inform purpose and need and ongoing project development.



**Monday, Feb. 12** 6 – 7:30 p.m. Ramsay Park Family Center 1301 Main St., Watsonville

**Tuesday, Feb. 13** 6 – 7:30 p.m.

Live Oak Grange 1900 17th Ave., Santa Cruz

#### VIRTUAL

Beginning Feb. 5 at sccrtc.org/zeprt



#### 

#### **Next Steps**

#### **PROJECT CONCEPT REPORT**

#### **Milestones and Engagement Opportunities**





## Thank you!

